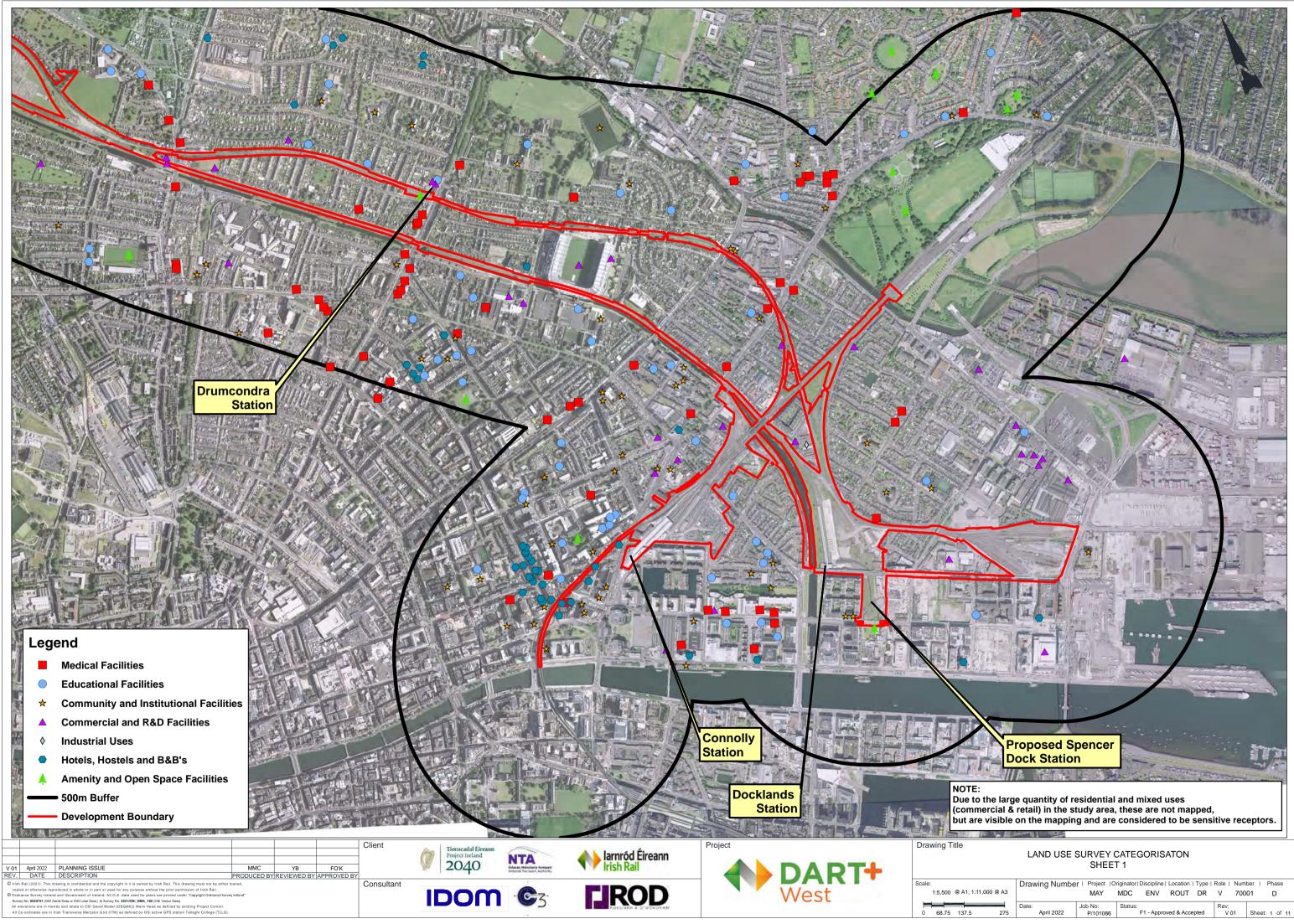


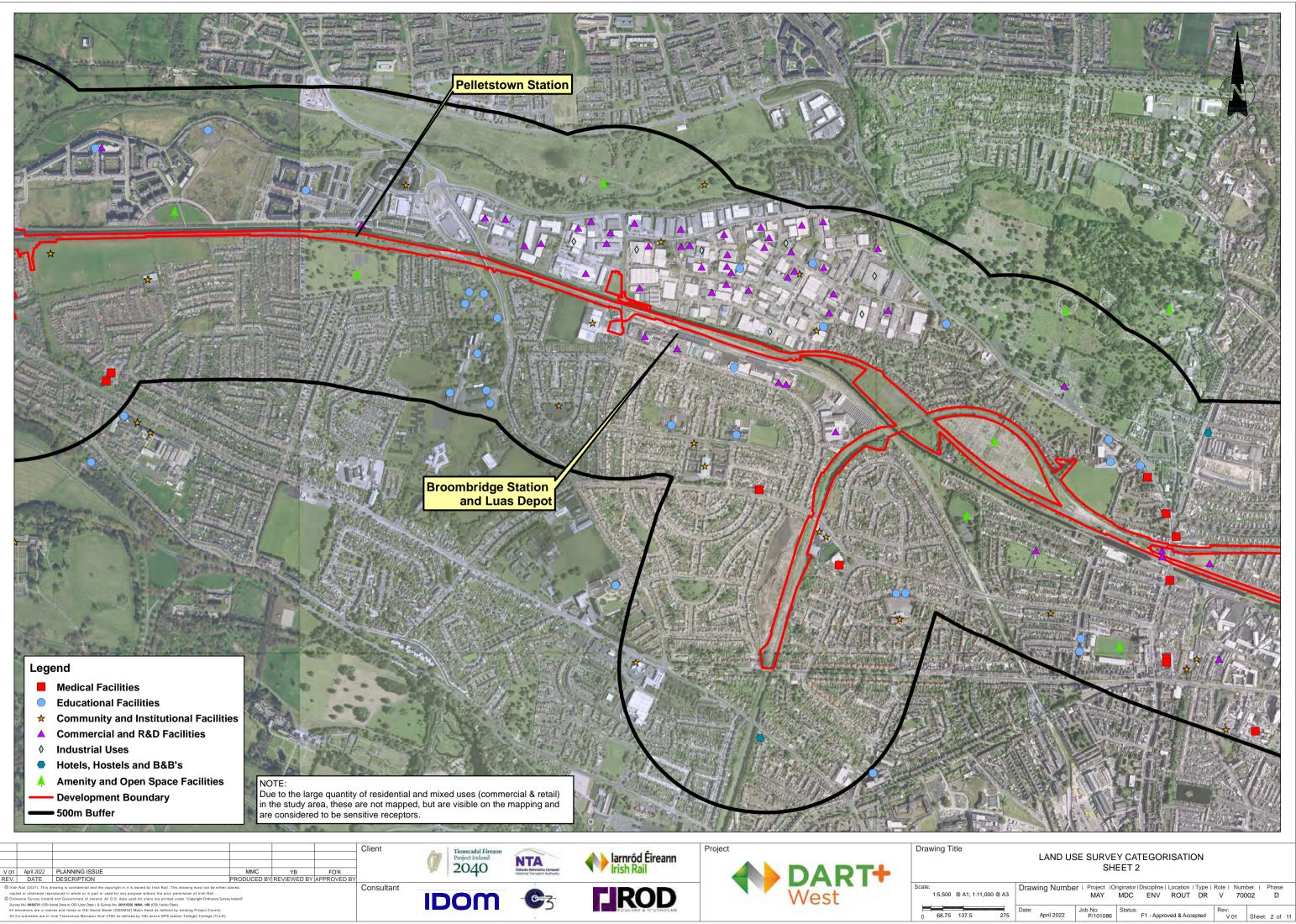
Survey No. 0039721 (OSI Aerial Data or OSI Lidar Data) & Survey No. 2021/OSi_NMA_180 (OSi Vector Data).
All elevations are in metres and relate to OSi Geoid Model (OSGM02) Malin Head as defined by existing Project Control.
All Co-ordinates are in Irish Transverse Mercator Grid (ITM) as defined by OSi active GPS station Tallaght College (TLLC

JUU @ A3		IVIAT	NDC	EINV	ROUT	DR	v	7000	0	D	
2,000	Date: April 2021	Job No: P/101086	Status:	F1 - Appr	oved & Acc	epted	Rev: V	01	Sheet:	1 of	1

0 500 1,000



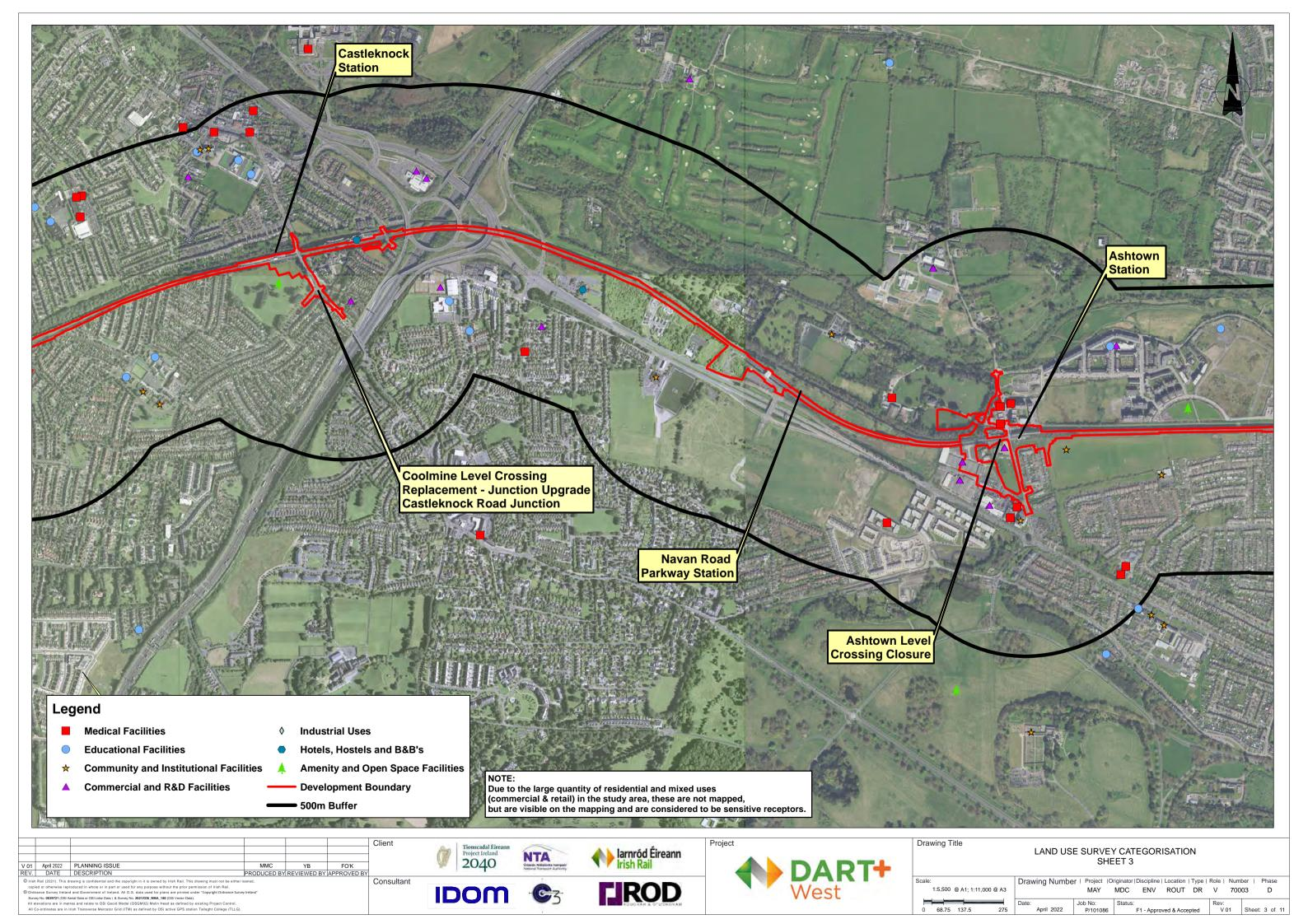
		IVI/AT	NIDO		ROOT	DIX	v	100	01	υ	
275	Date: April 2022	Job No: P/101086	Status:	F1 - Appro	oved & Acce	pted	Rev: V (01	Sheet:	1 of	f 11

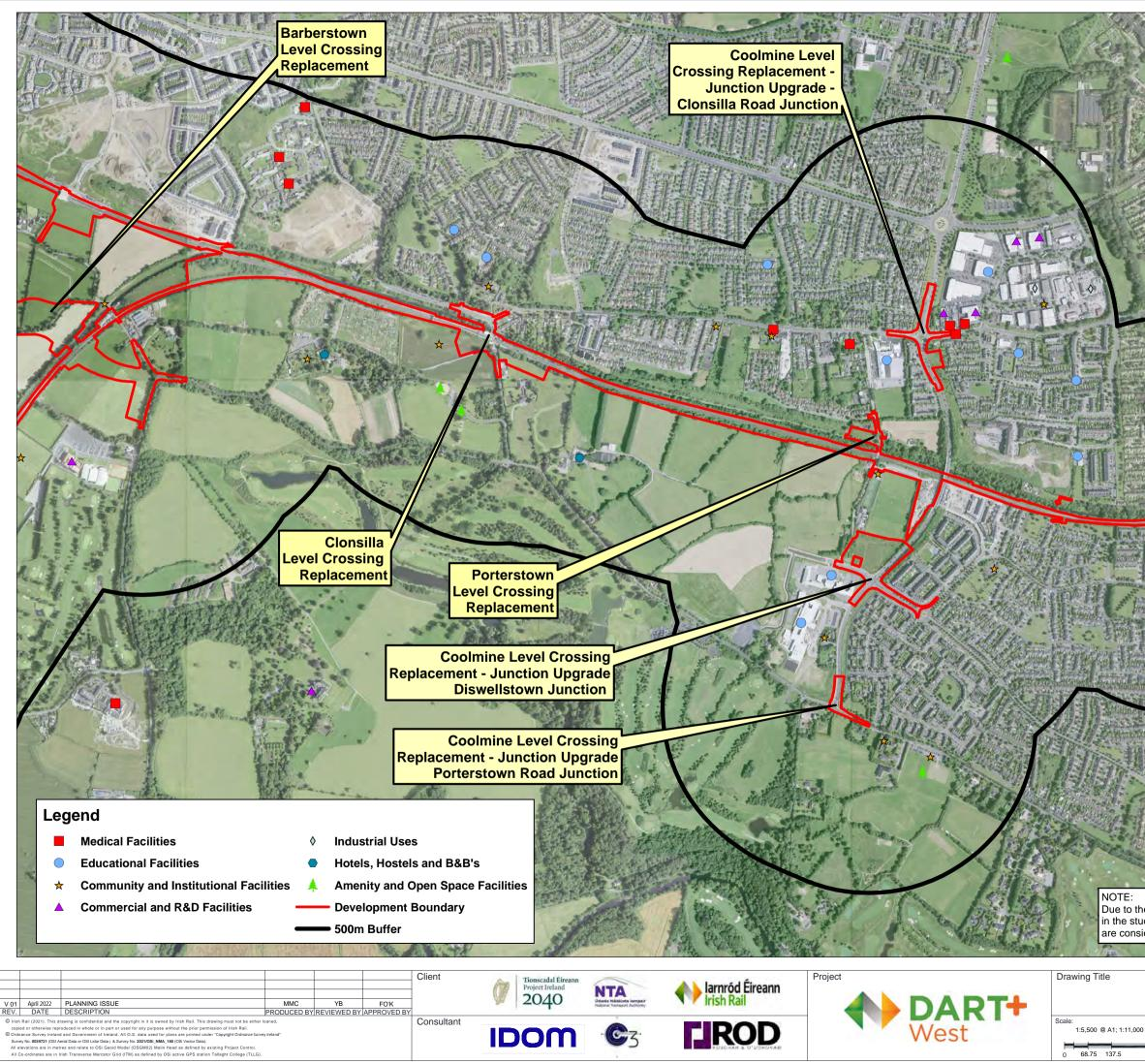


April 2022

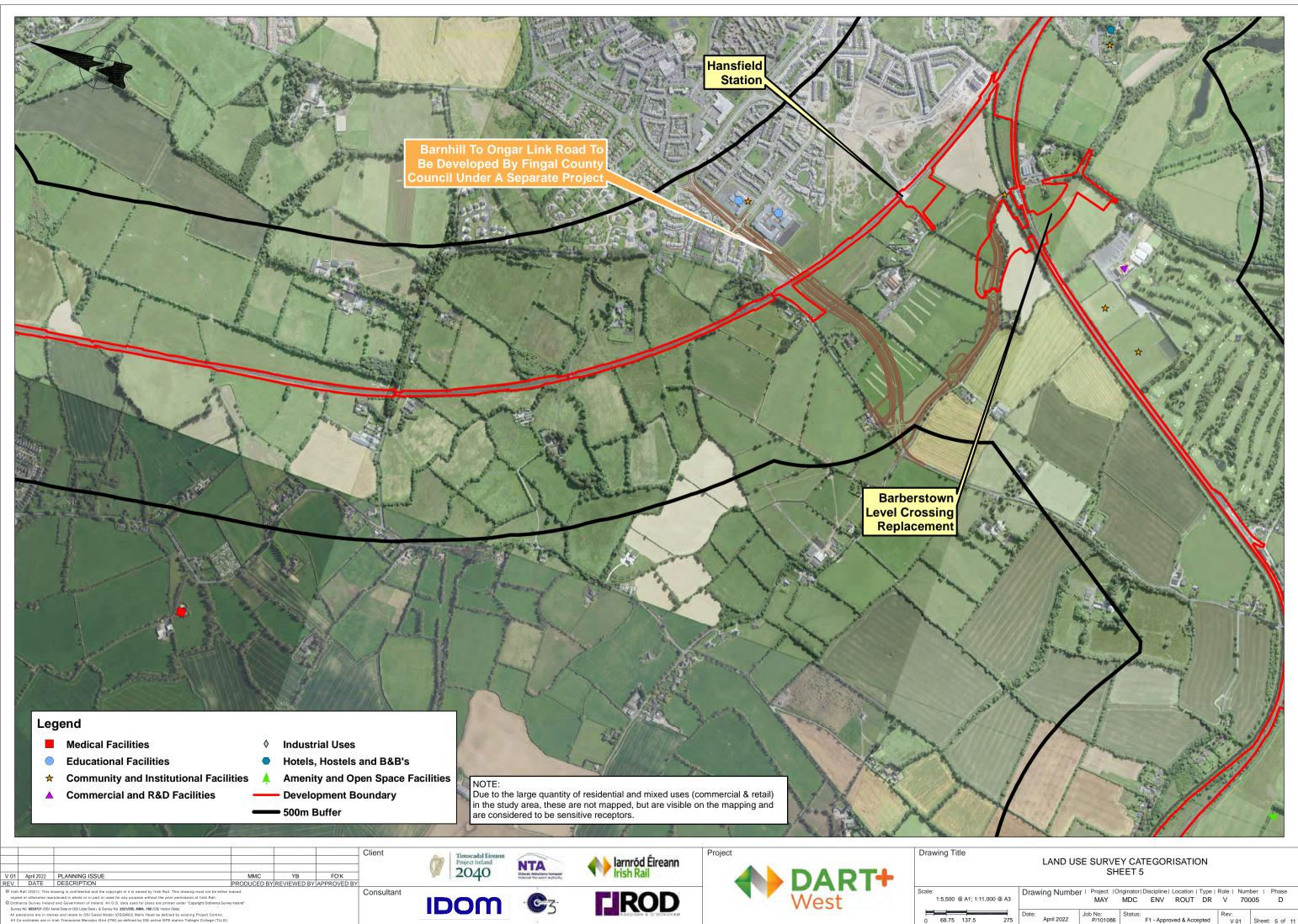
275

hv OSi acti

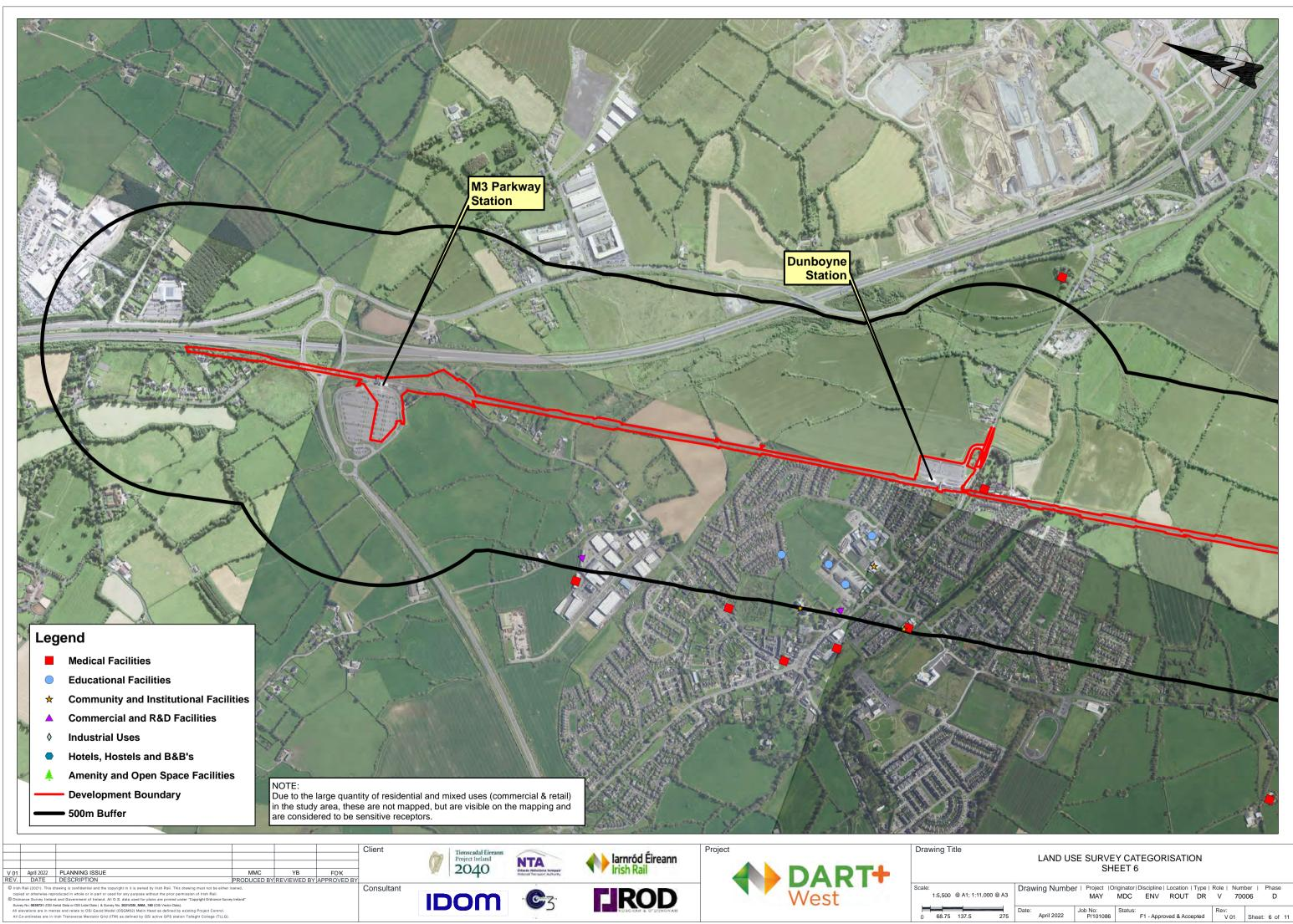




Coolmine Level Crossing Closure	
ILITIN ILITING	
he large quantity of residential and mixed uses (commercial & retail) udy area, these are not mapped, but are visible on the mapping and didered to be sensitive receptors.	
LAND USE SURVEY CATEGORISATION SHEET 4 Drawing Number Project Originator Discipline Location Type Role Number Phase	
0 @ A3 Date: April 2022 P/101086 Status: F1 - Approved & Accepted V 01 Sheet: 4 of 11	

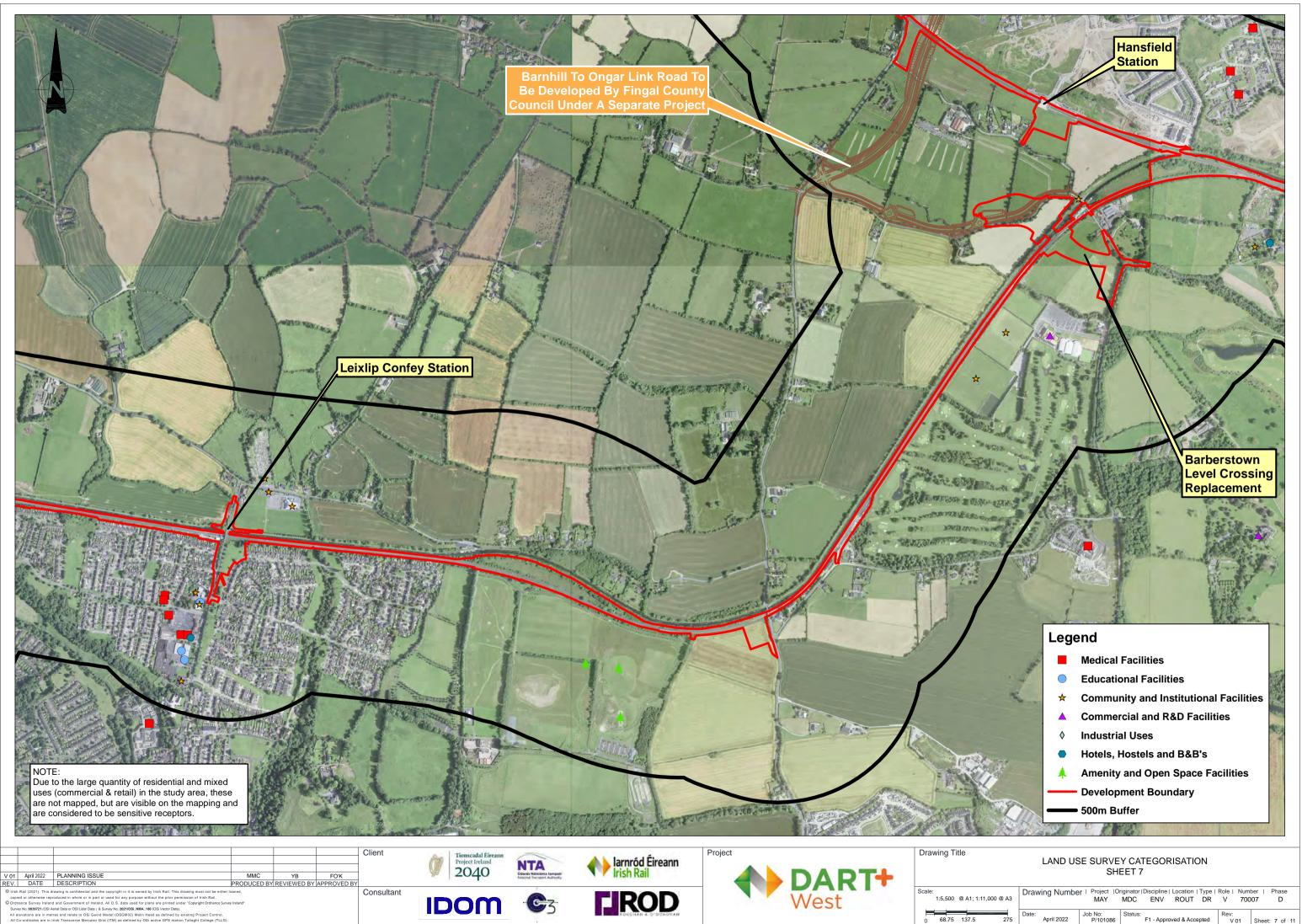


00 @ A3	Drawir	ng Numbe	r Project O MAY	riginator MDC	Discipline ENV	Location ROUT	Type DR	Role V	Num 700		Phase D	
275	Date:	April 2022	Job No: P/101086	Status:	F1 - Appro	oved & Acce	epted	Rev: V	01	Sheet:	5 of	11

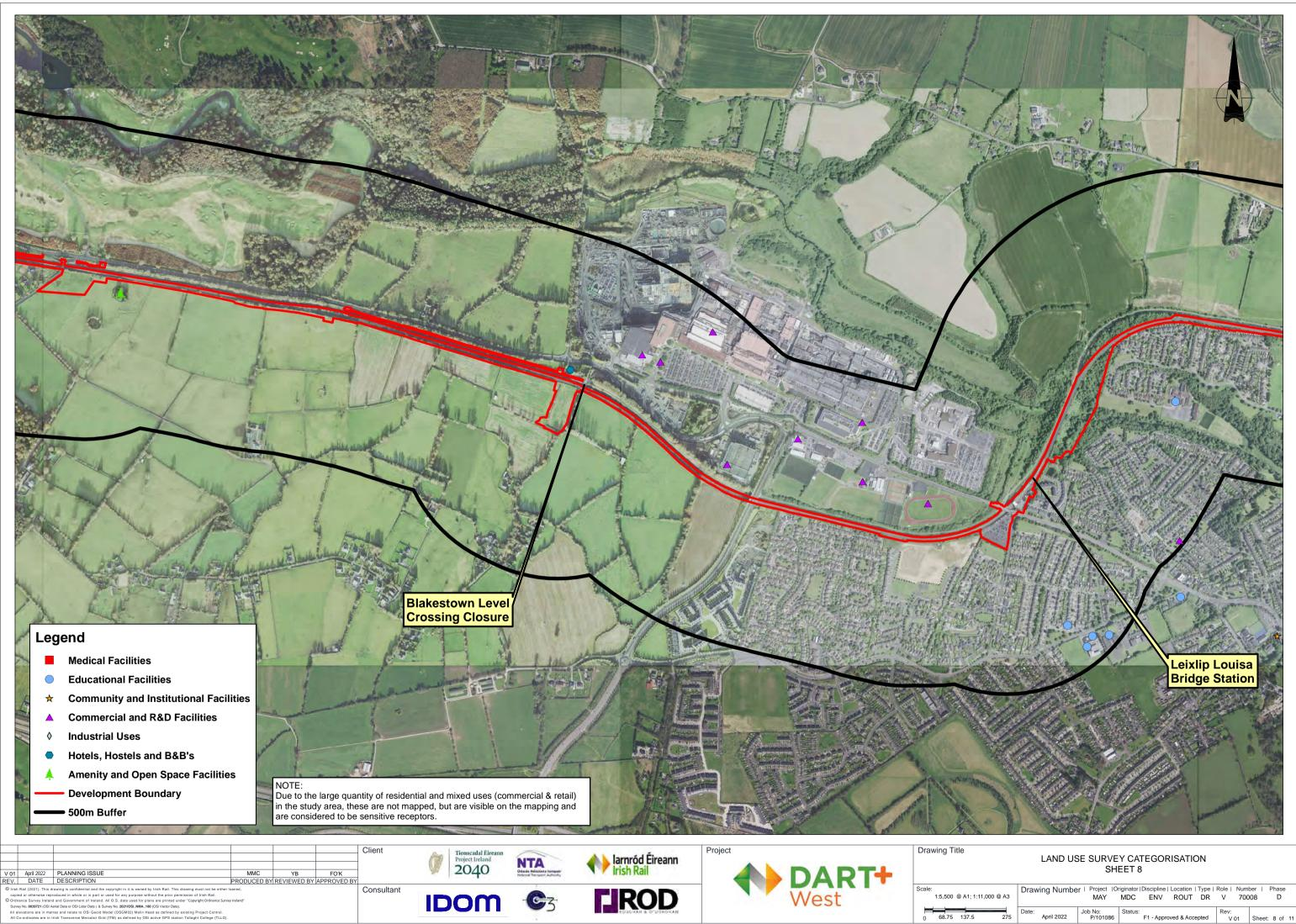


275	Date: April 2022	Job No: P/101086	Status:	F1 - Approved & Accepted	Rev: V 01	Sheet: 6 of 11

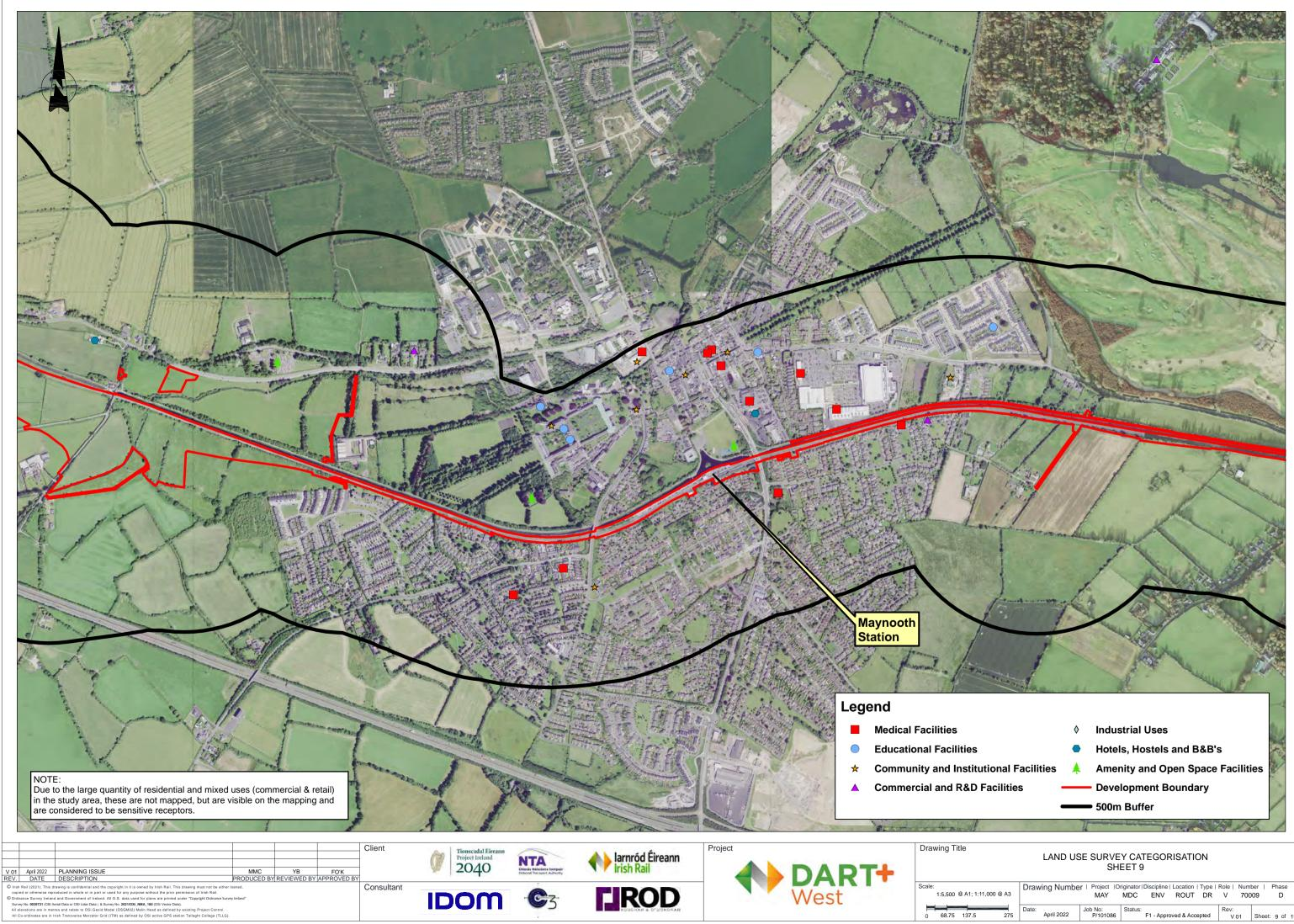
0 68.75 137.5



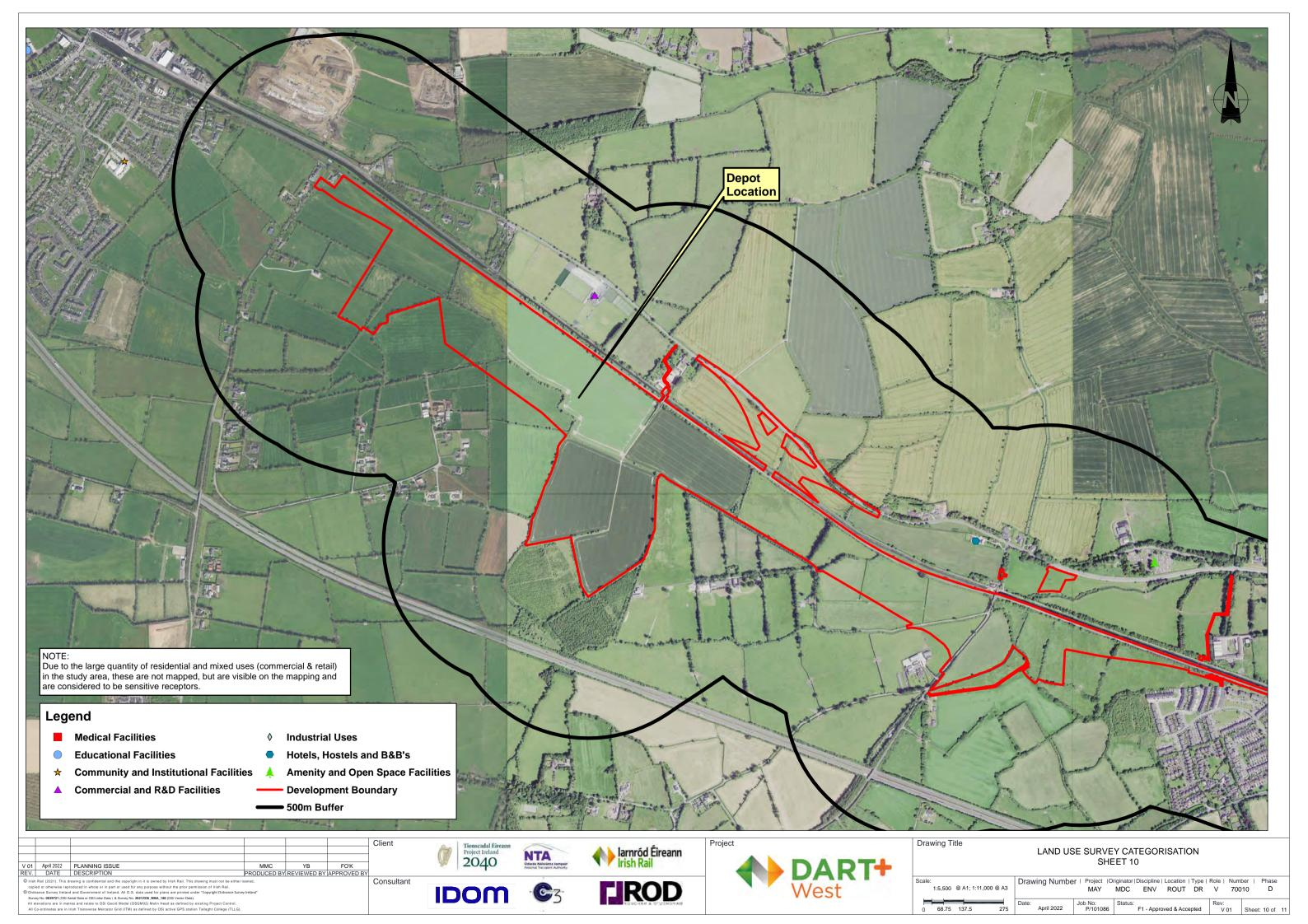
,000 @ A3	Drawing Numbe	r Project O MAY	riginator MDC	Discipline ENV	ROUT	Type DR	Role V	Numl 700		Phase D	•
275	Date: April 2022	Job No: P/101086	Status:	F1 - Approved & Accepted			Rev: V	D1	Sheet:	7 of	11



000 @ A3	Drawing Numbe	r Project O MAY	riginator MDC	Discipline ENV	Location ROUT	Type DR	Role V	Num 700		Phase D	
275	Date: April 2022	Job No: P/101086	Status:	F1 - Appro	oved & Acce	epted	Rev: V	01	Sheet:	8 of	11



000 @ A3	Drawing Numbe	r Project O MAY	riginator MDC	Discipline ENV	Location ROUT		Role V	Numl 700		Phase D	•
275	Date: April 2022	Job No: P/101086	Status:	F1 - Appro	oved & Acc	epted	Rev: V	01	Sheet:	9 of	11





250

Legend

Medical Facilities

- \bigcirc Educational Facilities
- **Community and Institutional Facilities** ☆
- **Commercial and R&D Facilities**
- \diamond Industrial Uses
- Hotels, Hostels and B&B's
- Amenity and Open Space Facilities 4
- **Development Boundary**
- 500m Buffer

NOTE: Due to the large quantity of residential and mixed uses (commercial & retail) in the study area, these are not mapped, but are visible on the mapping and are considered to be sensitive receptors.

